

Jalanethra e-Service Portal





Jalanethra e-Service Portal

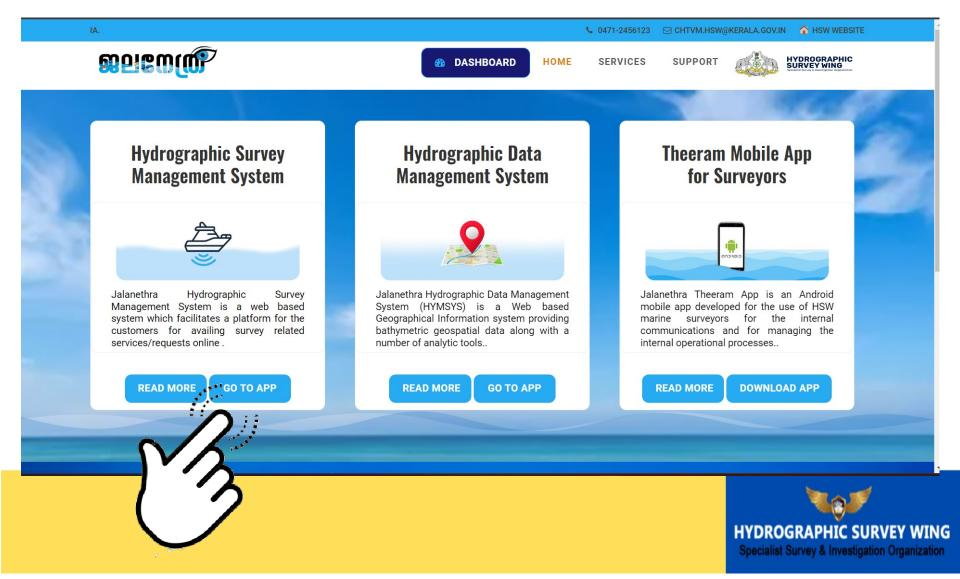
Visit Our Website: https://jalanethra.hsw.kerala.gov.in/



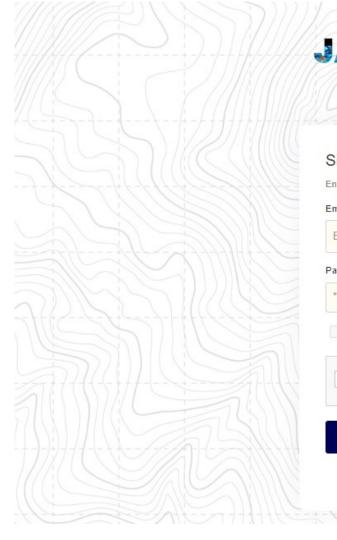


Jalanethra e-Service Portal

url : https://jalanethra.hsw.kerala.gov.in/



Create New Account/ Login





Sign in to account - Customer

Enter your email & password to login

Email ID

Email ID Password

Remember password Forgot password?

show

l'm not a robot reCAPTCHA Princy * Terma



Don't have account? Create Account



Create New Account

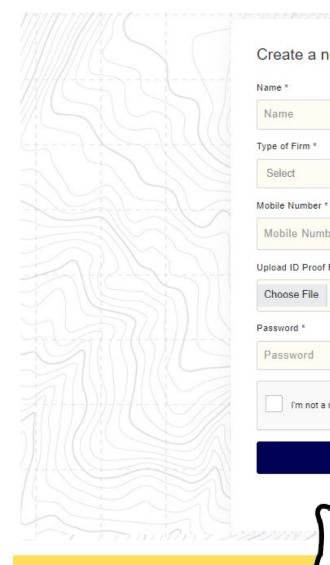
Name

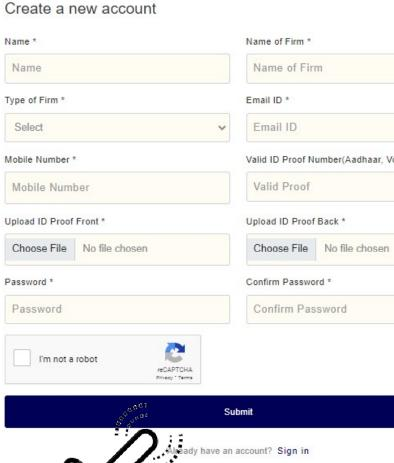
Select

Choose File

Password *

Password





Valid ID Proof Number(Aadhaar, Voter ID, License) *



Customer Dashboard

JALANETHRA

Dashboard

D Services

- Hydrographic Survey
- Tidal Observation
- Bottom sample collecti...
- Dredging Survey
- Hydrographic Chart
- Underwater Videograp...
- Current Meter Observa..
- Side Scanning Sonar
- Topographic Survey
- Sub Bottom Profilling
- Bathymetry Survey
- ft My Requests
- Requested Services



8

Search

0

Hydrographic Survey

Total Ongoing Services

0

Services

Hydrographic Surveying is an important civil engineering service that determines the physical features of an underwater area. The user is advised to keep the following information's ready before beginning of service requesting. Purpose of study, location, type of water body, scale (line spacing), tentative data, Bench mark details and drawings or maps if available are the pre requisites. The result of Hydrographic surveying will be provided in the form of bathy metric charts or xyz data in some cases.

Request Survey



0

Total Rejected Requests

0

D

Tidal Observation

Tidal observations mean continuous observations of regular eustatic sea level changes caused by tide generating forces such as sun and moon and atmospheric pressure, winds and more. Tidal observation data is used for the purpose of determination of datum planes, establishment of tidal bench marks, publication of tide tables, maintenance of records of rise and fall of tide, study of tides and tidal phenomena etc prior to request in tidal observation data the user should be able to provide nurnose location neriod and hench mark datails if

Request Survey



Q

0

0

Total Invoice Received

User

Bottom Sample Coll..

Bottom sediment sampling helps to learn about the mineral and chemical composition of floor of sea and other water bodies Hydrographic Survey Wing is capable of collection of samples only, (no analysis is done). The location, depth of sampling, quantity etc. should be provided while requesting a bottom sample collection services.

Request Survey

HYDROGRAPHIC SURVEY WING Specialist Survey & Investigation Organization

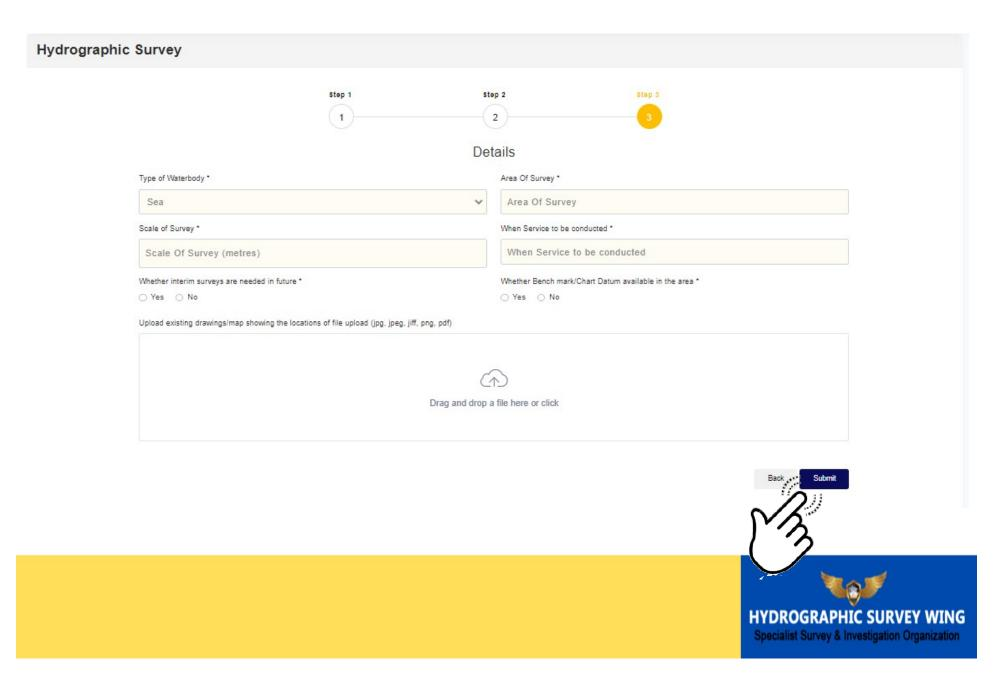
Total Pending Requests

Submit a Survey Request

	Step 1		2 2	3 Step 3		
		Basic	Details			
Name			Designation *			
User	User			Designation		
Whether Govt./Private/ Public	Whether Govt./Private/ Public Sector undertaking/person			t (for government departments) *		
Individual	Individual			✓ Name of Department		
Type of organization *	Type of organization *			Others		
Engineering	Enaineerina			Others		
Purpose *	Purpose *			Additional service needed *		
Name of project or sp	Name of project or specify the purpose			Select Here		
Brief description of type of wo	rk *					
Location, scale, form	at of result required					



Submit a Survey Request



Available Services

D Services

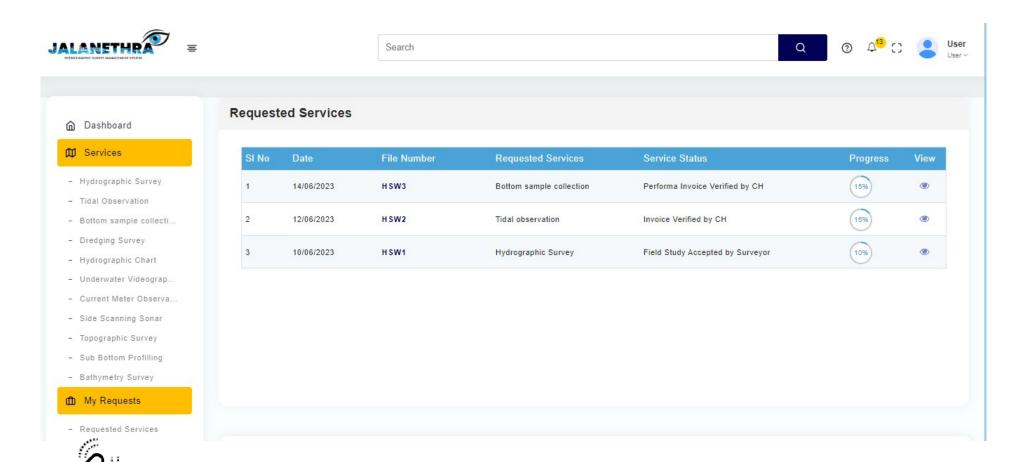
- Hydrographic Survey
- Tidal Observation
- Bottom sample collecti...
- Dredging Survey
- Hydrographic Chart
- Underwater Videograp...
- Current Meter Observa...



- Side Scanning Sonar
- Topographic Survey
- Sub Bottom Profilling
- Bathymetry Survey



My Services – Requested Services

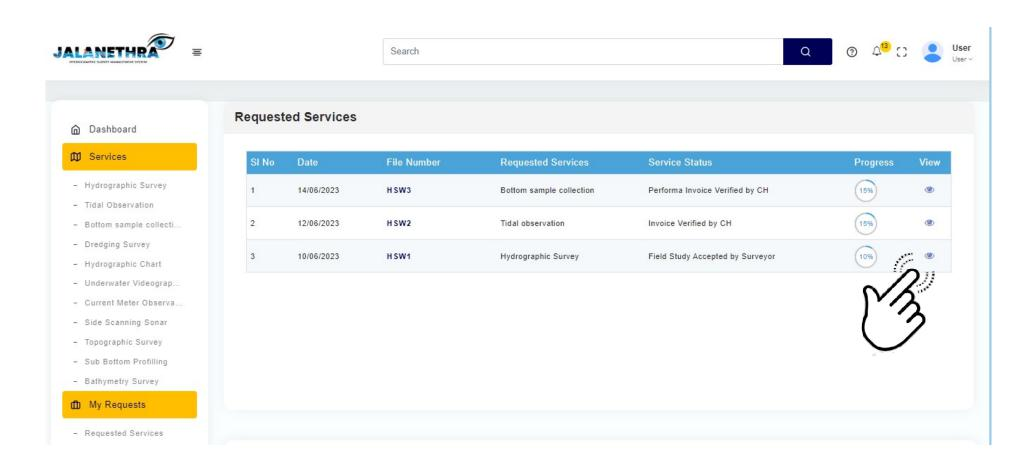




Submit Payment Receipts

			Su	rvey Charges	
board		Amount		Head Of Account	
	a In Figures	25000		1051-80-800-96-03-mis-HSW (through Treasury In words / e-treasury)	
ces	In Words	twenty five thousand rupees only			
raphic Survey			9/7 Dia3	se Tear Here &	
bservation				I: 32AAAGH0628E1Z2)	
sample collecti			Amount	Bank Account Details	
ng Survey	CGST	9%	2250		
jraphic Chart vater Videograp	b SGST	9%	2250		
t Meter Observa	IGST	-	· · · · · · · · · · · · · · · · · · ·	A/c no: 00000037884341757, SBI, Fort, Trivandrum. IFSC: SBIN0060333	
canning Sonar	Total(in figures) 4500)		
aphic Survey			thousand five hundred rupees only		
ottom Profilling					
	Grand Total (a+b) (in fig Rs. 29500.00	gures):		Grand Total (a+b) (in words): Rs. twenty nine thousand five hundred rupees only	
equests .					
sted Services					
	Upload receip	t			
	Choose File	No file chosen			
				Submit Cancel	
				MA	

My Services – Requested Services



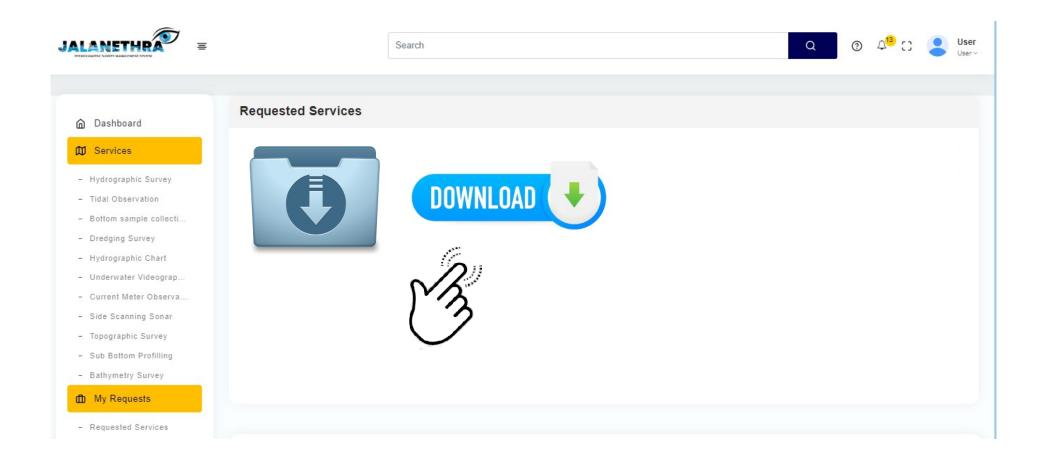


Timeline/Progress

HSW3 0 Performa Invoice Verified by CH - Chief Hydrographer - Geroshkumar V O 14/06/2023 10:33:42am 0 Performa Invoice Verified by Marine Surveyor O 14/06/2023 10:32:47am 0 Draftsman Created Performa Invoice O 14/06/2023 10:31:13am 0 Assigned Draftsman for Performa Invoice Preparation - Chief Hydrographer - Geroshkumar V O 14/06/2023 10:28:27am 0 Field Study Verified by Marine Surveyor - ETA O 14/06/2023 10:27:04am 0 Field Study Conducted by Surveyor O 14/06/2023 09:52:39am 0 Field Study Accepted by Surveyor O 14/06/2023 09:51:13am 0 Field Study Assigned to Surveyor O 14/06/2023 09:50:57am 0 Service Request Accepted - Chief Hydrographer - Geroshkumar V O 14/06/2023 09:19:08am 0 Service Request Pending O 14/06/2023 09:12:48am

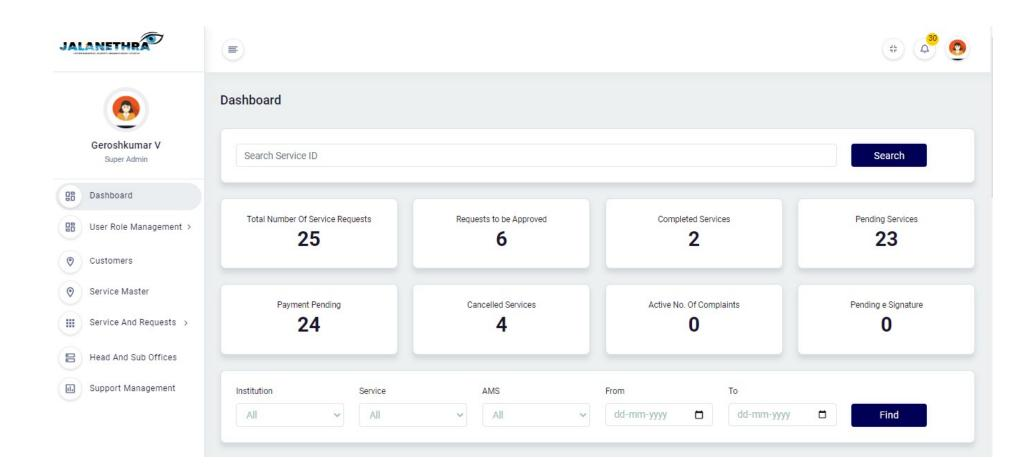


My Services – Requested Services






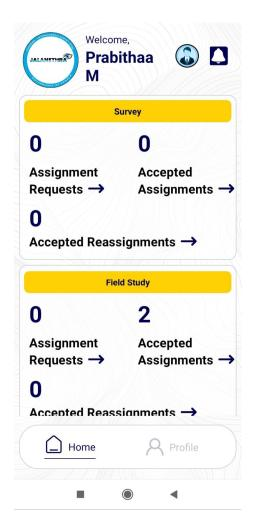
Chief Hydrographer Admin Dashboard





Marine Surveyors









Thank You

Visit Our Website: https://jalanethra.hsw.kerala.gov.in/



3rd Floor, KSUM, CDAC Building, Technopark,Thiruvananthapuram Kerala, India

info@gaudesolutions.com www.gaudesolutions.com Call Us: +91 77 36 44 39 67 Accredited with



